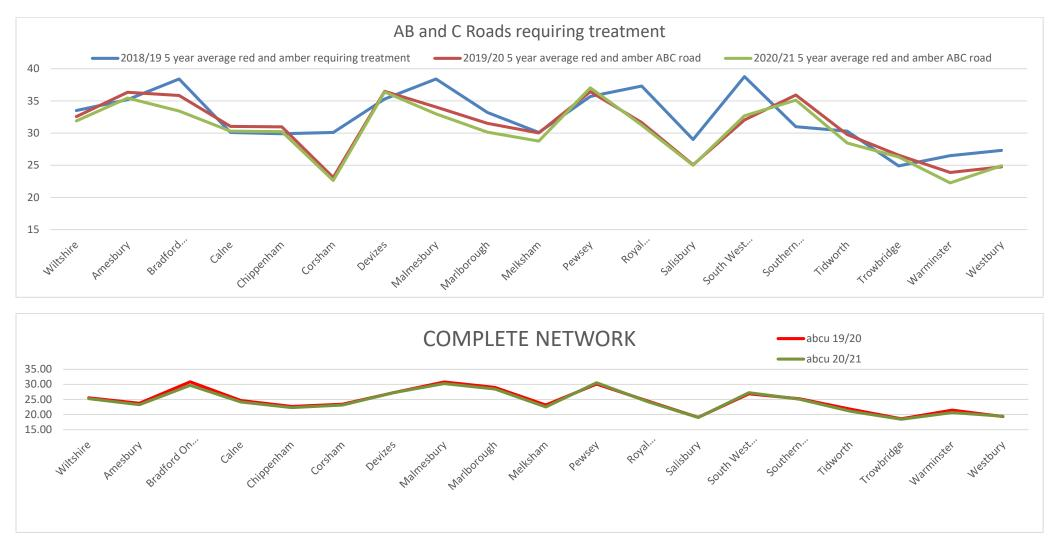
Wiltshire Highways Maintenance Programme 2022/23 – 2026/27

Trowbridge Area Board Rev 1

Wiltshire Council

CURRENT CONDITION BY AREA BOARD

TOTAL % OF THE ADOPTED NETWORK REQUIRING MAINTENANCE



A 5 year average is used to monitor the condition of the network due to the surveying regime of undertaking a 50% network length

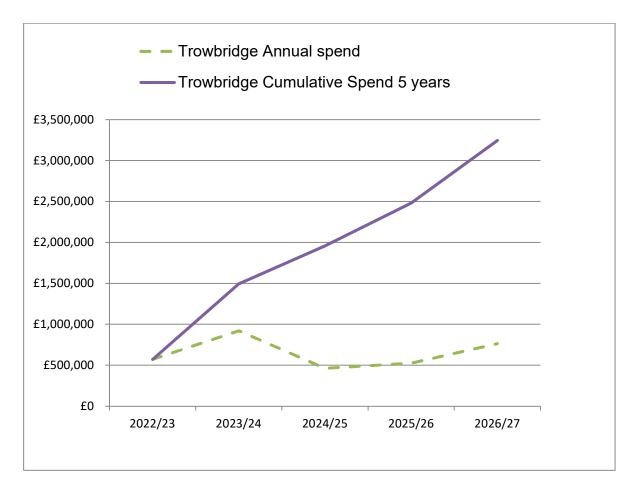
The graphs show that even with a deteriorating network the targeted maintenance schemes are generally improving the overall condition of the roads within Wiltshire, a rolling 5 year programme and funding process is designed to allocate resources to those areas with a higher percentage of poor roads based on their network length. The target is for all area boards to be at the same low level of around 20% of the network requiring some form of maintenance

Spend profile

	Trowbridge Annual spend	Trowbridge Cumulative Spend 5 years
2022/23	£571,916	£571,916
2023/24	£920,982	£1,492,898
2024/25	£463,000	£1,955,898
2025/26	£525,000	£2,480,898
2026/27	765,000	£3,245,898
total	£3,245,898	

£3,376,918 average 5 year Wiltshire area board budget

CONDITION 5-year average red and amber requiring treatment	Wiltshire	Trowbridge
AB and C roads 2018/19	33.5	24.9
AB and C roads 2019/20	32.57	26.57
AB and C roads 2020/21	31.90	26.30
2019/20 Unclassified	18.50	10.60
2020/21 Unclassified	18.60	10.60



Some schemes have been postponed due to covid issues, i.e. if they are on the route to a vaccination centre or to a key industrial area, these works have been moved to 2022/2023, potential budget issues may mean they are delayed for longer. The condition table is to be updated THE AREA BOARD CHANGES ARE IN PROGRESS

The following pages detail the schemes that have been considered in the 5year plan,

TROWBRIDGE AREA BOARD

DELAYED WORKS DUE TO COVID or BUDGET ISSUES

Road number	lifecycle number	General description	Description from	Description to	Treatment	Length	Year
C361	TROW_20_0003	MORTIMER STREET, TROWBRIDGE (INC SPURS TO CH)	LONGFIELD ROUNDABOUT	END / NEWTOWN	SURFACING	360	2021/22
UC	TROW_21_0005	KINGS GARDENS HILPERTON	FROM WYKE ROAD JUNCTION	TO END OF CUL-DE-SAC	SURFACING	165	2021/22

UC	TROW_22_0002	CHURCH LANE, NORTH BRADLEY	WESBURY ROAD	SOUTHWICK ROAD	MICRO ASPHALT	852	2022/23
UC855802	TROW_22_0003	BELLEFIELD CRESCENT	ST THOMES ROAD SW	ST THOMAS ROAD TROWBRIDGE	MICRO ASPHALT	400	2022/23
UC845401	TROW_22_0004	IRELAND NR SOUTHWICK LAST HALF	APPX HALF WAY TO BEND	END OF BOTH RESIDENTIAL SPURS	SURFACE TREATMENT	250	2022/23
C397	TROW_22_0005	BROOK ROAD TROWBRIDGE	WINGFIELD ROAD	BRADFORD ROAD	SURFACE TREATMENT	1030	2022/23
UC	TROW_22_0006	EASTVIEW ROAD INC BELLMOUTHS	GLEBE ROAD	BLAIR ROAD	RECYCLE	250	2022/23

C361	TROW_20_0003	MORTIMER STREET, TROWBRIDGE (INC SPURS TO CH) COVID TEST CENTRE LOCATION	LONGFIELD ROUNDABOUT	END / NEWTOWN	SURFACING	360	2023/24
UC855602	TROW_23_0001	RUTLAND CRESCENT TROWBRIDGE	BRADLEY ROAD TROWBRIDGE	DURSLEY ROAD TROWBRIDGE	SURFACE TREATMENT	500	2023/24
UC855603	TROW_23_0002	ASHMEAD TROWBRIDGE	RUTLAND CRESCENT	RUTLAND CRESCENT	SURFACE TREATMENT	400	2023/24
UC855830	TROW_23_0003	LANGFORD ROAD TROWBRIDGE	MELTON ROAD/LANGFORD ROAD	FRANCIS STREET TROWBRIDGE	SURFACE TREATMENT	750	2023/24
UC855824	TROW_23_0004	MELTON ROAD TROWBRIDGE	SEYMOUR ROAD TROWBRIDGE	MELTON RD/LANGFORD RD TROWBRIDGE	SURFACE TREATMENT	230	2023/24
UC865822	TROW_23_0005	VICTORIA ROAD (SPINE) TROWBRIDGE	A361 JUNC VICTORIA ROAD	WYKE ROAD TROWBRIDGE	SURFACE TREATMENT	1029	2023/24

C49	TROW_23_0007	BRATTON ROAD WEST ASHTON	FROM A350 JUNCTON	30MPH LIMIT	SURFACE TREATMENT	800	2023/24
A361	TROW_23_0008	county way	MINI A361 RELIEF ROAD	THE LAMB ROUNDABOUT	SURFACE DRESSING	tbc	2023/24
A363	TROW_23_0009	A363 - WHITE HORSE RBT. TO WESTBURY ROAD RBT.	WHITE HORSE RBT.	WESTBURY ROAD RBT	SURFACE DRESSING	875	2023/24
C49	TROW_24_0003	WEST ASHTON RD	WEST ASHTON RD RBT	A350 WEST ASHTON	SURFACE DRESSING	1420	2023/24
C227	TROW_24_0004	WOODMARSH/WESTBURY ROAD LOOP, NORTH BRADLEY			MICROASPHALT	1200	2023/24

UC825403	TROW_23_0006	LOOP ROAD AND HOOPERS POOL	A361	END	SURFACE TREATMENT	1000	2024/25
UC	TROW_24_0005	HOOPERS POOL SOUTHWICK CUL-DE-SAC	JUNCTION BY NUMBER 1 HOOPERS POOL	END OF LANE PAST MOOREFIELD FARM	SURFACE DRESSING	528	2024/25
A363	TROW_24_0006	TRINITY ROUNDABOUT TROWBRIDGE	COMPLETE ROAD AROUND TRINITY CHURCH		SURFACING	330	2024/25
UC	TROW_24_0007	B3106	STALLARD STREET	MARSH ROAD	PRESERVATIVE	твс	2024/25
B3105	TROW_24_0008	B3105 - HAMMOND WAY	CANAL ROAD ROUNDABOUT	B3105 KINGS ARMS MINI RBT	SURFACE DRESSING	570	2024/25
B3106	TROW_24_0009	CANAL ROAD ROUNDABOUT	CANAL ROAD ROUNDABOUT	CANAL ROAD ROUNDABOUT	GROUTED ASPHALT	173	2024/25
UC	TROW_24_0010	DRYNHAM LANE	JUNCTION WILTSHIRE DRIVE	END OF ADOPTION	SURFACE DRESSING	510	2024/25
	TROW_25_0007	MANVERS STREET/FORE STREET	CHURCH STREET TROWBRIDGE	WICKER HILL	SURFACING	240	2024/25

A363	TROW_25_0001	A363 WOODMARSH ROUNDABOUT TO WHITE HORSE ROUNDABOUT	WOODMARSH ROUNDABOUT	WHITE HORSE ROUNDABOUT	SURFACE DRESSING	650	2025/26
A363	TROW_25_0002	A363 WOODMARSH ROUNDABOUT			SURFACING	110	2025/26
A363	TROW_25_0003	A363 WHITE HORSE ROUNDABOUT			SURFACING	130	2025/26
C393	TROW_25_0004	DEVIZES ROAD HILPERTON	B3105 CHURCH STREET	A361 ROUNDABOUT	SURFACING	900	2025/26

UC	TROW_25_0006	HELPS WELL ROAD	HILPERTON DRIVE	END HELPS WELL ROAD	SURFACING	твс	2025/26
UC	TROW_25_0008	LITTLE COMMON, NORTH BRADLEY	WESTBURY ROAD	END	SURFACE DRESSING	300	2025/26
UC	TROW_25_0009	ASHTON STREET, TROWBRIDGE	LARK DOWN	ALMA STREET	SURFACING	380	2025/26
B3106	TROW_25_0010	CONIGRE	BRITISH ROW	BACK STREET	SURFACING	158	2025/26

UC855403/1	TROW_24_0002	THE RANK NORTH BRADLEY	SOUTHWICK RD	END	SURFACING	360	2026/27
UC	TROW_24_0010	SPRINGFIELD PARK (NE & NW) TROWBRIDGE	HILPERTON ROAD	ST THOMAS ROAD	MICRO ASPHALT	402	2026/27
UC	TROW_26_0001	SILVER STREET LANE (A361 TO MARSTON ROAD) TROWBRIDGE	A361	MARSTON ROAD	SURFACE TREATMENT		2026/27
UC	TROW_26_0002	PITMAN AVE, ALLEN AND ROCK ROAD	A361	A361	MICRO ASPHALT	670	2026/27
A350	TROW_26_0003	A350 YARNBROOK	YARNBROOK ROUNDABOUT	WOODSIDE TRACTOR SALES	SURFACING	890	2026/27
B3105	TROW_26_0004	LEAP GATE ADOPTED AREA	BRIDGE DECK OVER BROOK	END OF ADOPTION IN LINE WITH GREEN LANE	SURFACING	390	2026/27
A363	TROW_26_0005	TROWBRIDGE ROAD / BROOK ROAD ROUNDABOUT INC ARMS	BRADFORD ROAD (TROWLE BRIDGE)	APPX NO 5 COCK HILL AND BROADMEAD	SURFACING	200	2026/27
A363	TROW_26_0006	A363 - WESTBURY ROAD WEST RAIL BRIDGE . TO YARNBROOK RBT.	WESTBURY ROAD WEST OF RAIL BRIDGE	YARNBROOK RBT	SURFACE DRESSING	320	2026/27

SITE BELOW DEPENDANT ON WESTBURY - STATION ROAD BRIDGE STRENGTHENING WORKS

B3097	TROW_22_0001	HAWKERIDGE ROAD, YARNBROOK	DURSLEY ROAD	HAWKERIDGE RD ROUNDABOUT	SURFACING	575	FF
-------	--------------	----------------------------	--------------	-----------------------------	-----------	-----	----

UC	TROW_FF_0001	BROKERSWOOD X-RDS TOWARDS NORRIS HILL FARM	BROKERSWOOD X-RDS	NORRIS HILL FARM	SURFACE DRESSING	900	FF
A361	TROW_FF_0002	FROME RD (COUNTY BOUNDARY TO 30MPH) SOUTHWICK	COUNTY BOUNDARY	A361 Dunkirk business park entrance	SURFACE DRESSING	450	FF
UC815501	TROW_FF_0003	VAGGS HILL	B3109/UC Dillybrook X-Rds	END TELLISFORD ROAD (WINGFIELD)	SURFACE DRESSING	1075	FF
A363	TROW_FF_0004	BRADLEY ROAD TROWBRIDGE	COLLEGE ROAD MINI	COUNTY WAY MINI	SURFACING	470	FF
	TROW_FF_0006	COUNTY WAY	THE LAMB RBT	WEST ASHTON ROAD RBT	RECONSTRUCTION	460	FF
A363	TROW_FF_0007	WINDSOR ROAD and A363 RBT	A363 WINDSOR ROAD ROUNDABOUT INC ARNS TO BACK OF ISLANDS	ADOPTED EXTENT WINDSOR ROAD	GROUTED ASPHALT	210	FF

5 year plan Is continued on the following pages Note where roads are being surface dressed they will be pre patched in the previous year

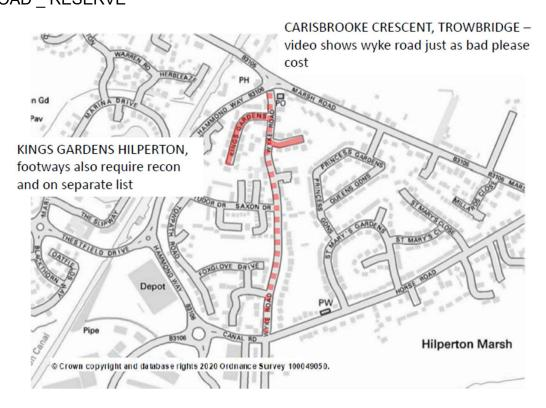
TROWBRIDGE AREA BOARD DELAYED WORKS DUE TO COVID or BUDGET ISSUES

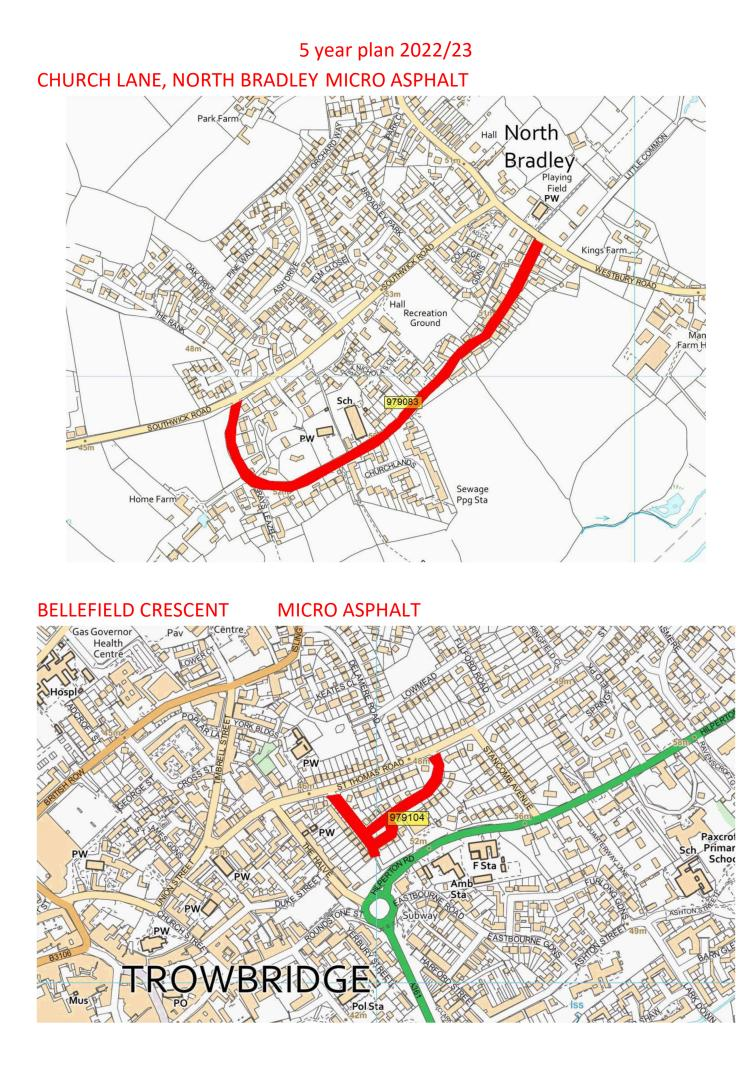
C361 MORTIMER STREET, TROWBRIDGE (INC SPURS TO CH) FROM LONGFIELD ROUNDABOUT to END / NEWTOWN

Length 360m Surfacing

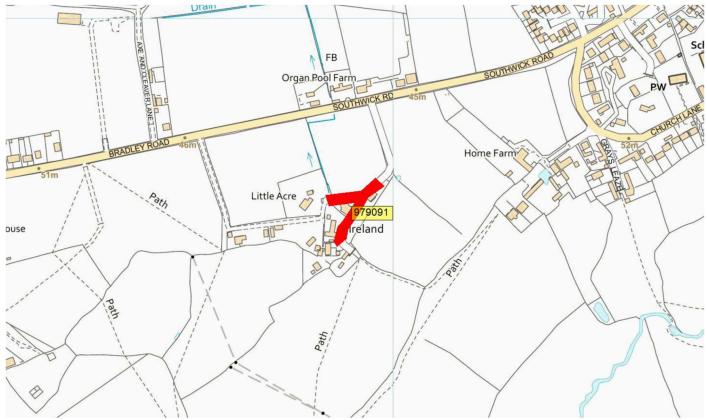


KINGS GARDENS HILPERTON FROM WYKE ROAD JUNCTION to END OF CUL-DE-SAC Length 165m Surfacing WYKE ROAD _ RESERVE



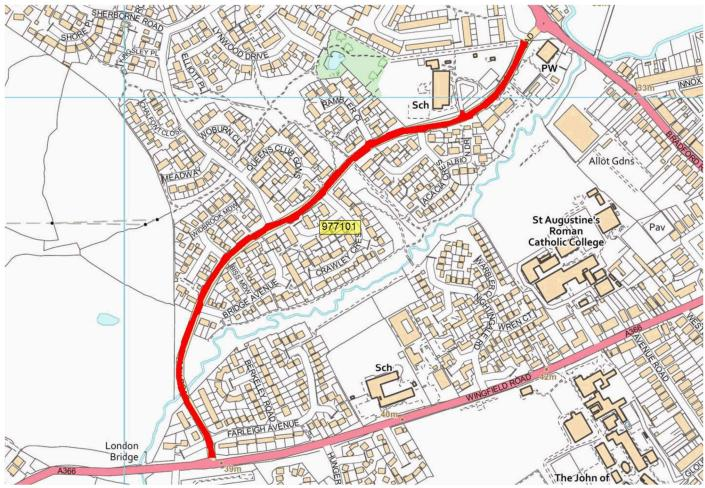


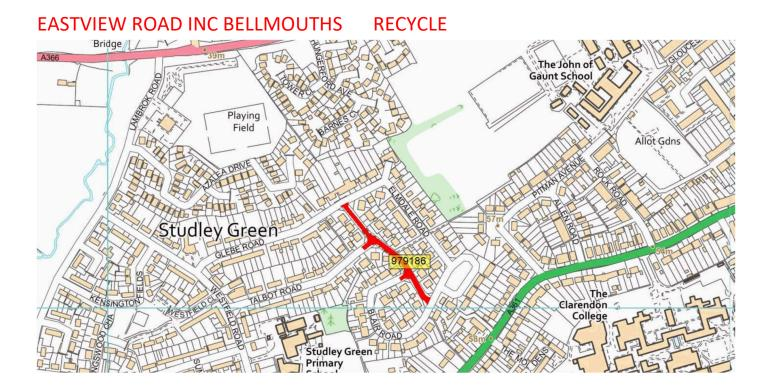
IRELAND NR SOUTHWICK LAST HALF SURFACE TREATMENT



BROOK ROAD TROWBRIDGE

SURFACE TREATMENT



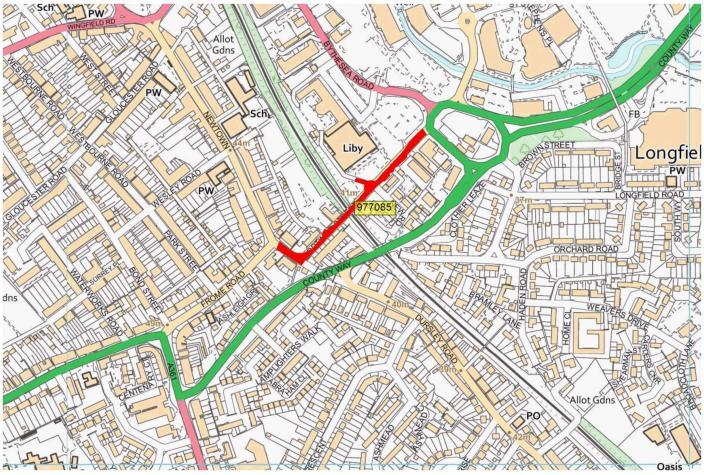


5 year plan 2022/23

MORTIMER STREET, TROWBRIDGE (INC SPURS TO CH)

COVID TEST CENTRE LOCATION

SURFACING



RUTLAND CRESCENT TROWBRIDGE SURFACE TREATMENT

Oas

Academ

Lower Studley

WILTON DRIVI

SOAD

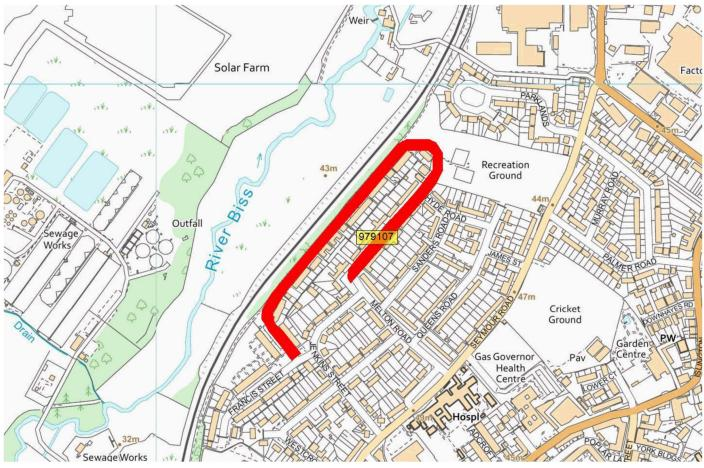
MELTON ROAD TROWBRIDGE SURFACE TREATMENT

The Clarendon College

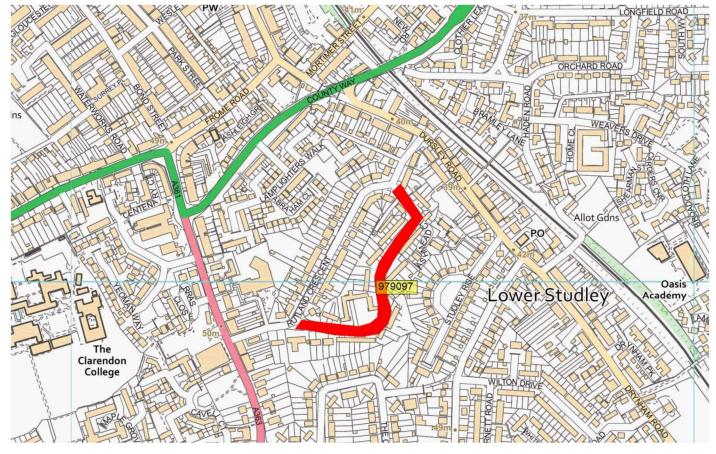
re



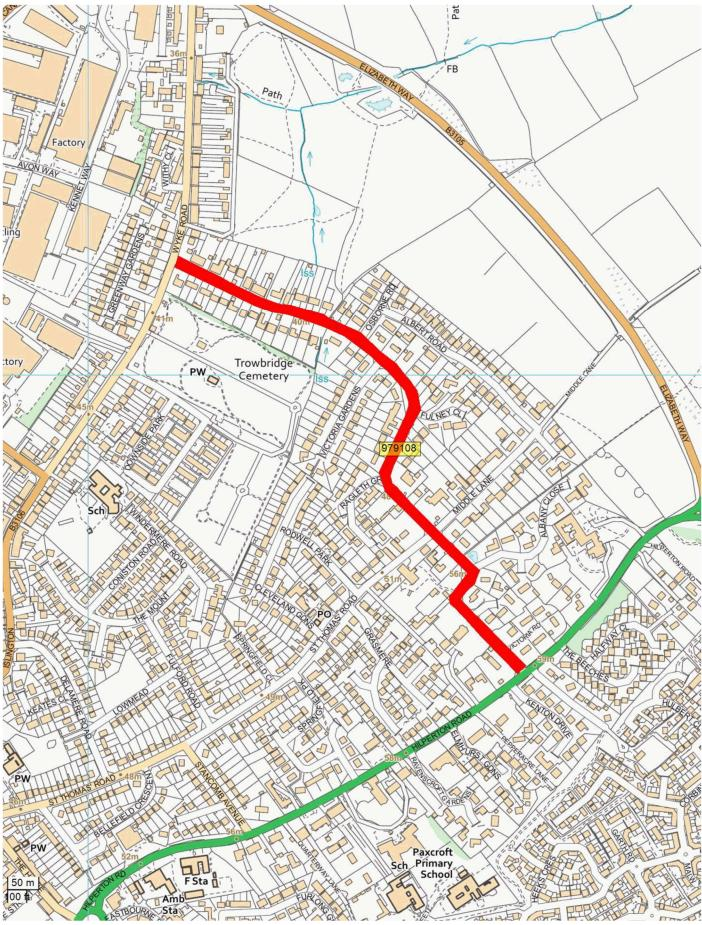
LANGFORD ROAD TROWBRIDGE SURFACE TREATMENT



ASHMEAD TROWBRIDGE SURFACE TREATMENT



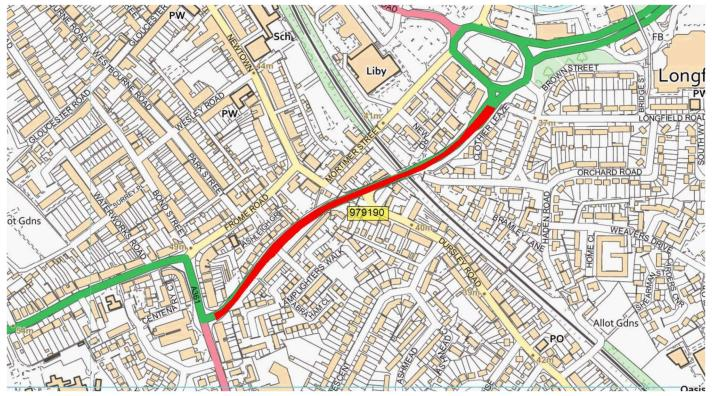
VICTORIA ROAD (SPINE) TROWBRIDGE SURFACE TREATMENT



BRATTON ROAD WEST ASHTON SURFACE TREATMENT

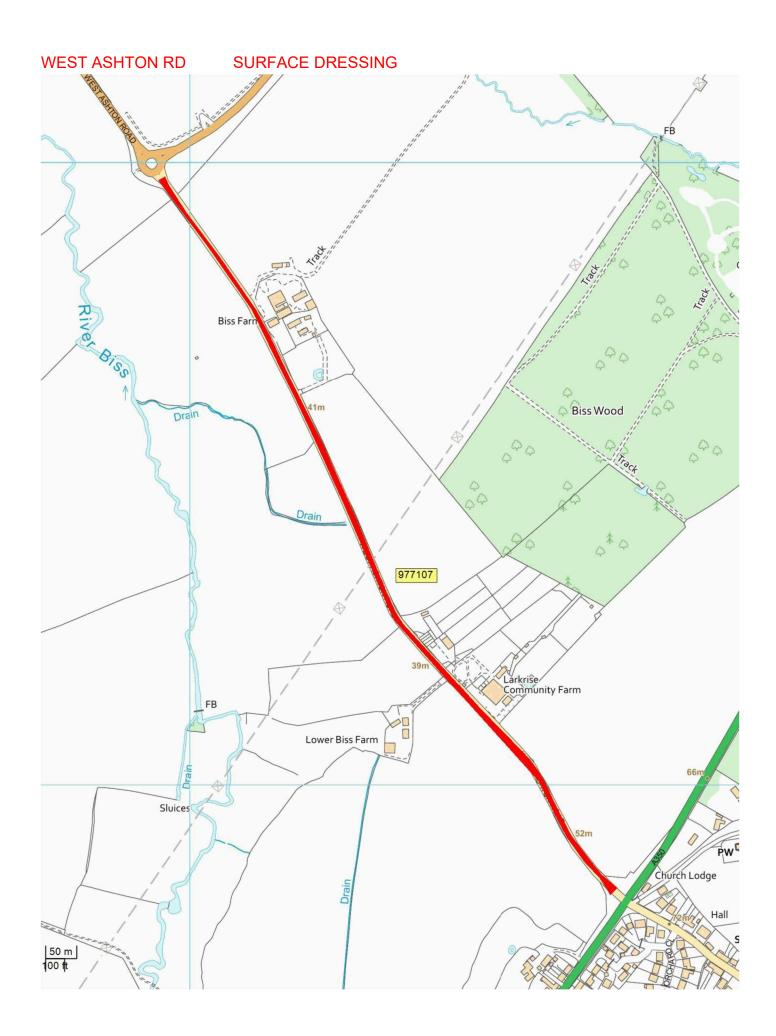


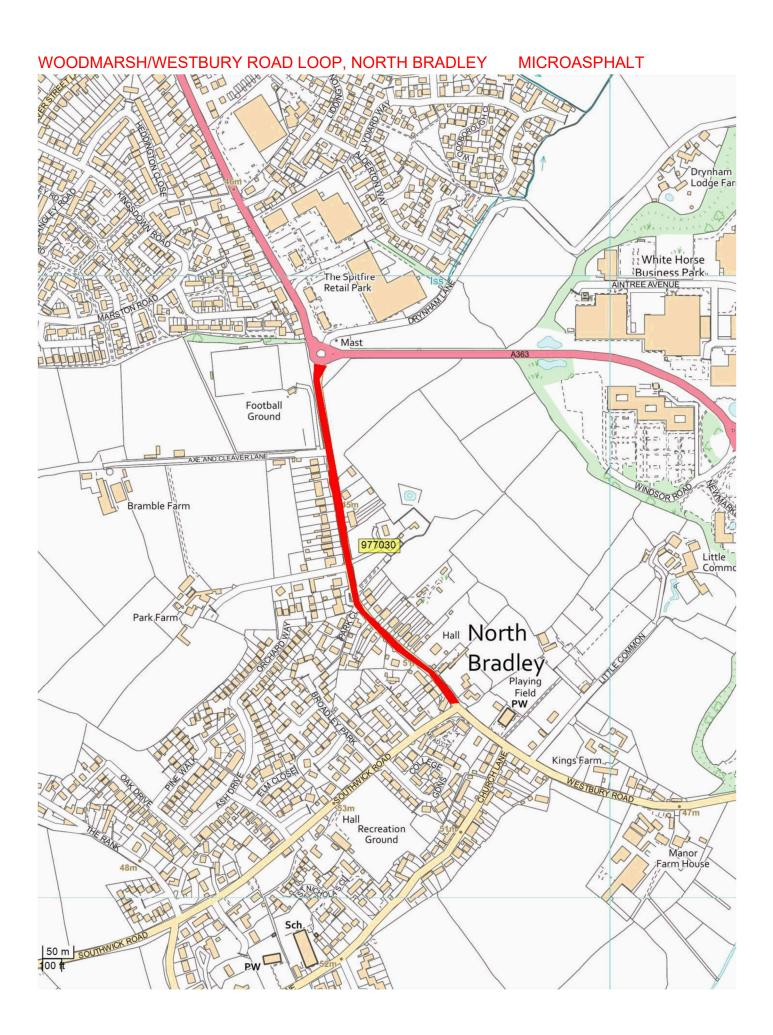
COUNTY WAY SURFACE DRESSING



A363 - WHITE HORSE RBT. TO WESTBURY ROAD RBT. SURFACE DRESSING

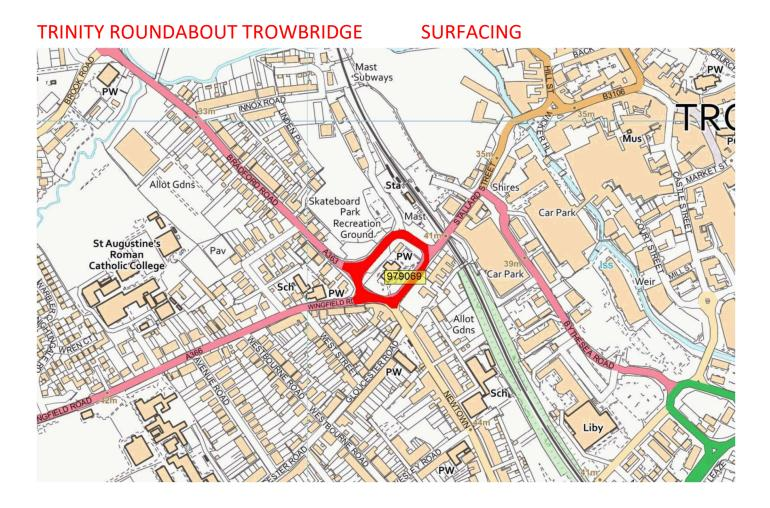




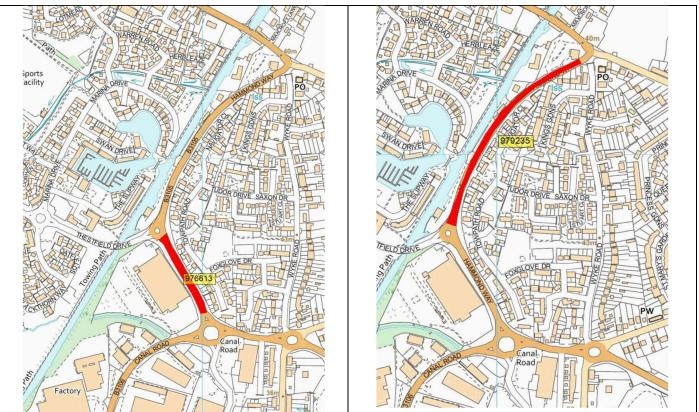


5 year plan 2024/25 LOOP ROAD AND HOOPERS POOL SURFACE TREATMENT Th Track 10 Hunters Lodge Flaxfield Farm Hoopers Pool Marshfield Dunkirk Farm Dunkirk Business Park AN GREEN 0 Ashley Farm ·14, Blue Barn Farm 979090 Windsor Cottage Whittakers Farm Drain FB

SURFACE DRESSING HOOPERS POOL SOUTHWICK CUL-DE-SAC Ashley Farm Blue Barn Farm 00 Dr. Windsor Cottage PL Whittakers F n Drain FB Marsh Mead 🎽 Mutt Marsh Fa 979085 ks Lake Farm Hooper's Pool Farm FB Moorfield Farm Jse Ws 0 ain Drain Drain



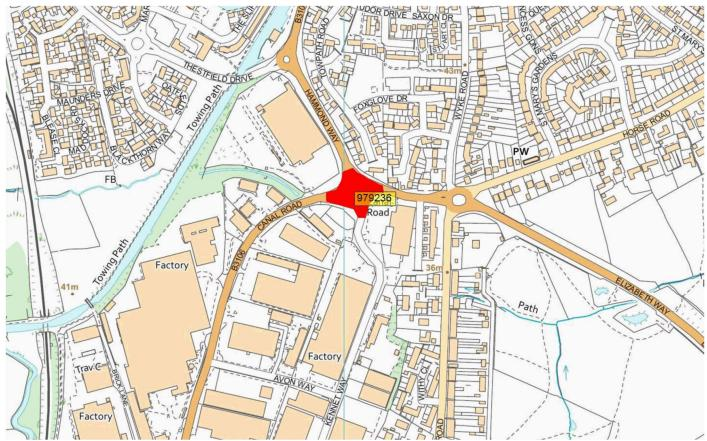
B3105 - HAMMOND WAY SURFACE DRESSING





CANAL ROAD ROUNDABOUT

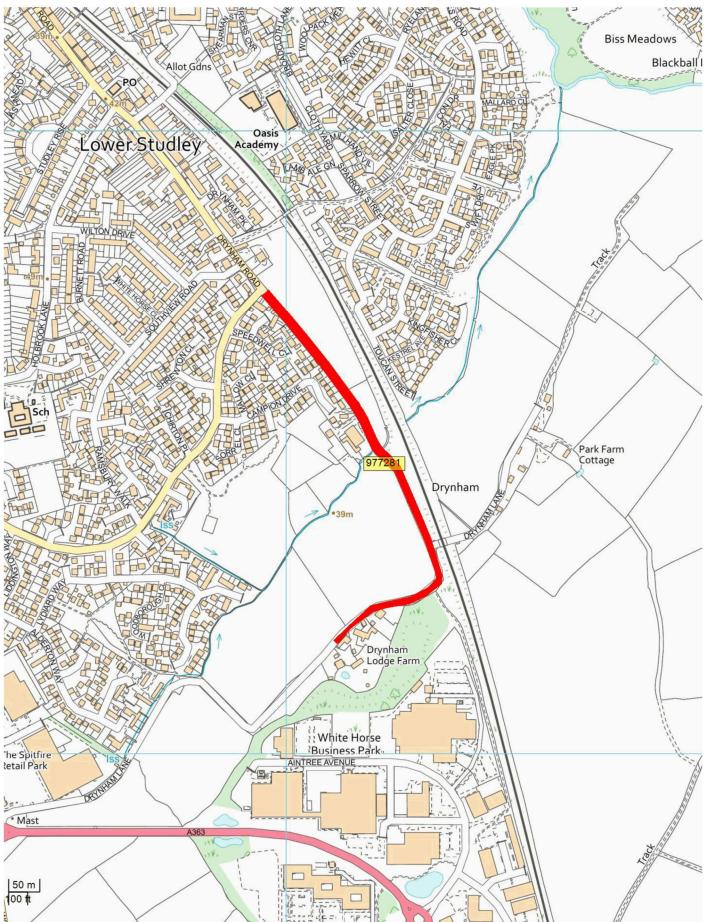
GROUTED ASPHALT



MANVERS STREET/FORE STREET SURFACING



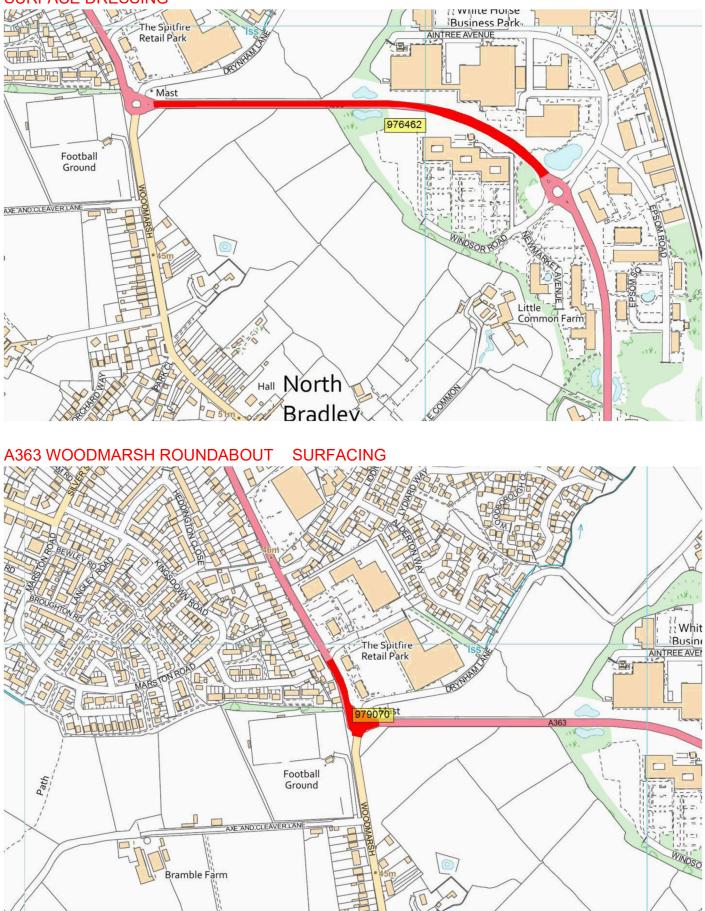
DRYNHAM LANESURFACE DRESSING

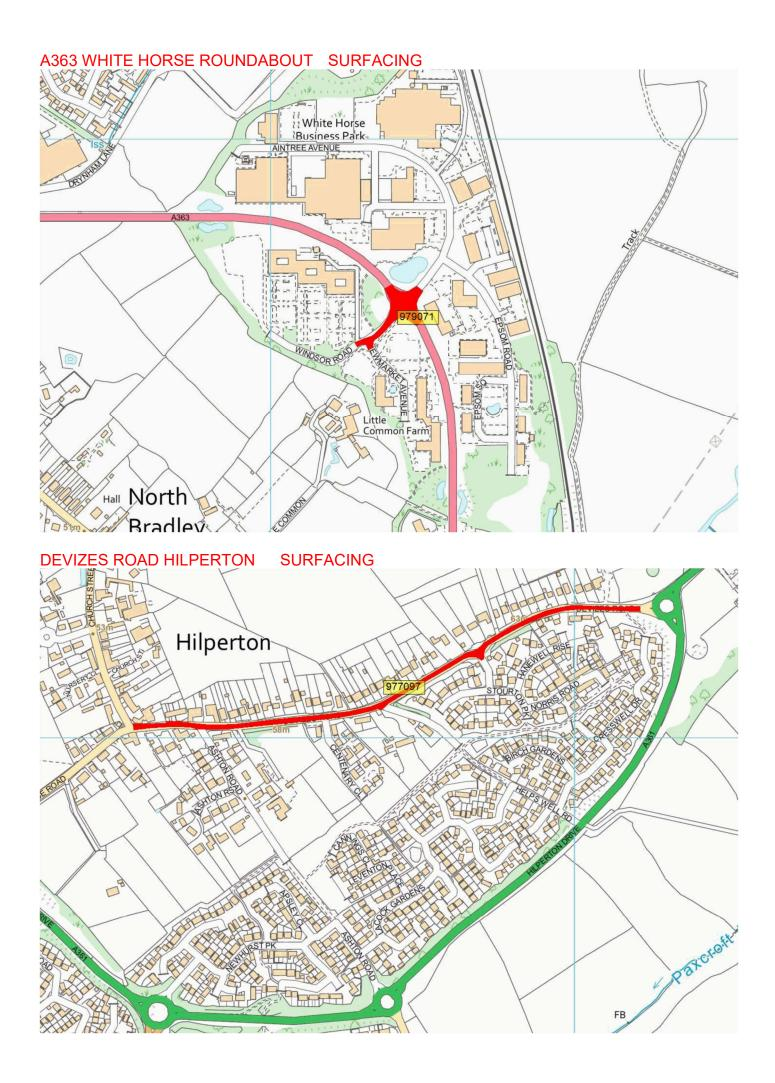


5 year plan 2025/26

A363 WOODMARSH ROUNDABOUT TO WHITE HORSE ROUNDABOUT

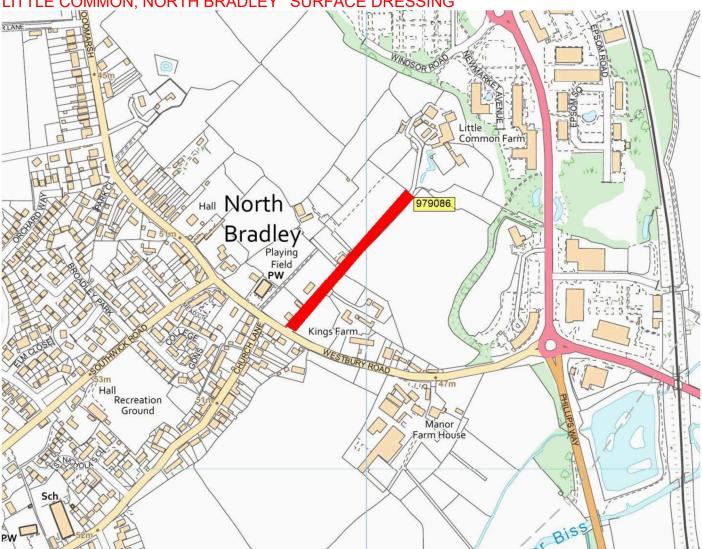
SURFACE DRESSING

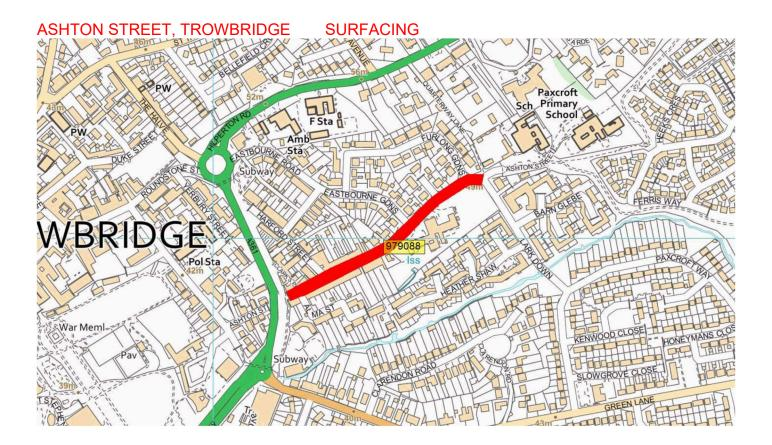


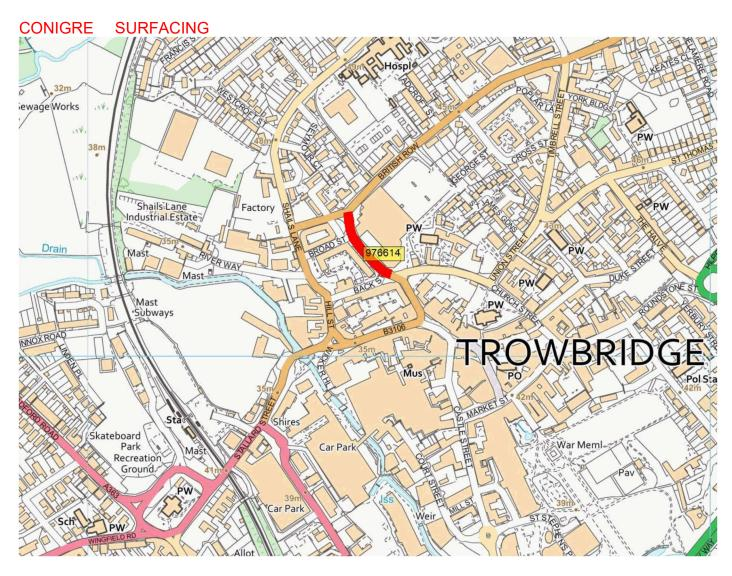


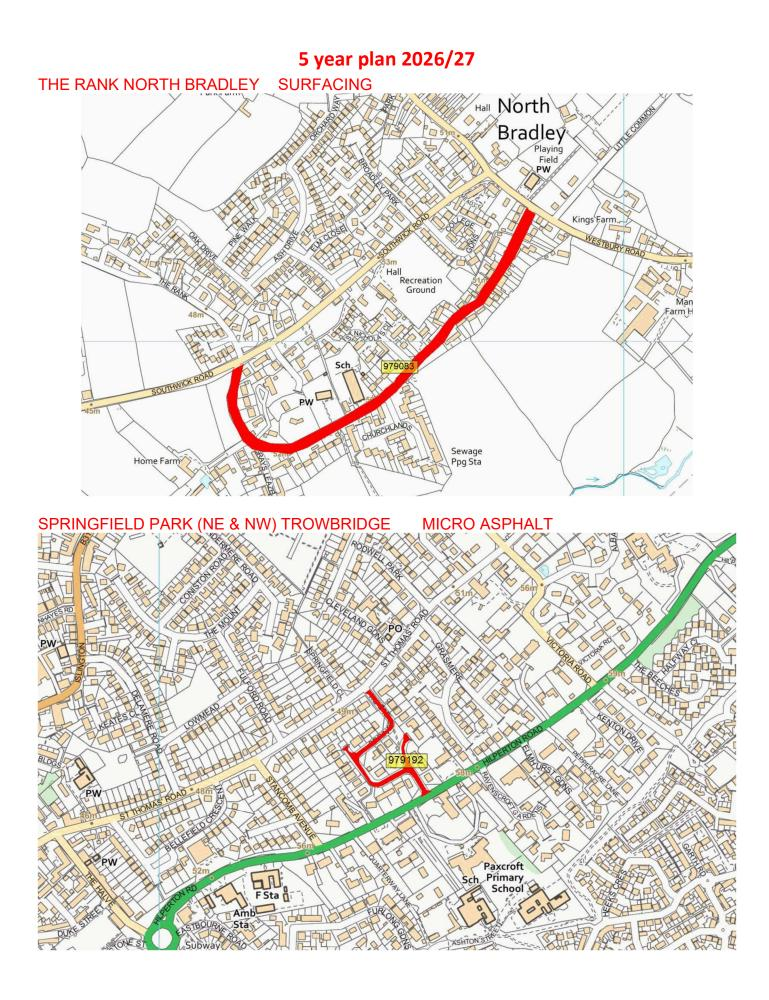


LITTLE COMMON, NORTH BRADLEY SURFACE DRESSING

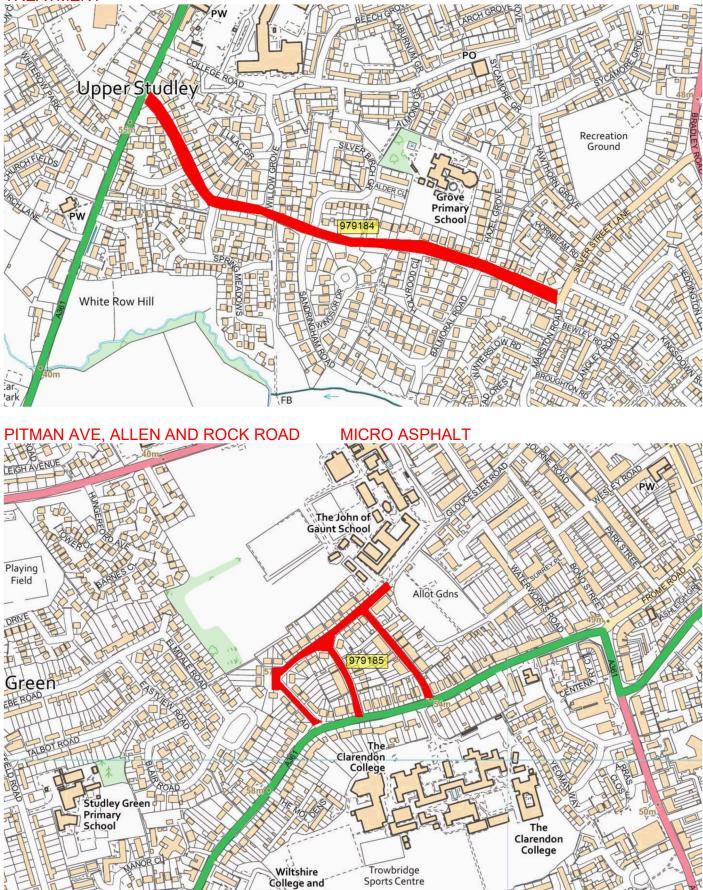






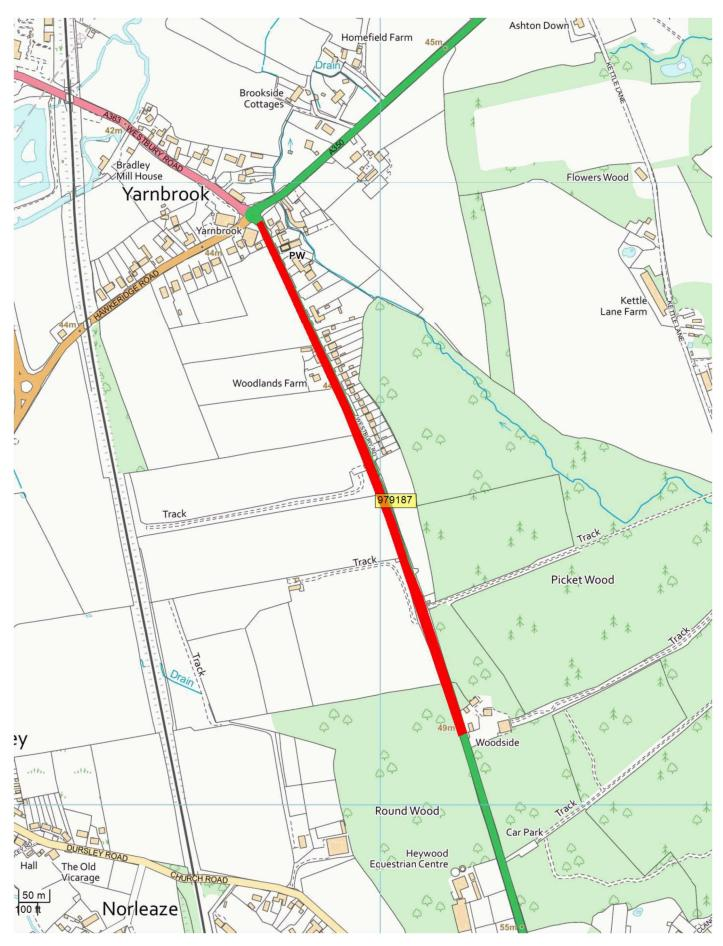


SILVER STREET LANE (A361 TO MARSTON ROAD) TROWBRIDGE SURFACE TREATMENT



A350 YARNBROOK





LEAP GATE ADOPTED AREA SURFACING

